Photographs of the application route

Source: officer site visits 24 & 30 June 2021



Photograph 1, at point A looking north onto Babcary Road



Photograph 2, at point A looking south



Photograph 3, just south of point A looking back towards point A



Photograph 4, between points A and A1 looking towards point A1



Photograph 5, just north of point A2 looking towards point A2



Photograph 6, near point A2 looking towards point A3



Photograph 7, near point A2 looking towards A1




Photograph 8, south-east of point A2 and east of the route looking towards point A3



Photograph 9, near point A3 looking across school sports grounds towards point B



Photograph 10, between points A3 and B looking towards point A3



Photograph 11, at the junction of footpaths WN 23/40 and WN 23/38 looking towards point B $\,$



Photograph 12, between points B and C, looking towards C



Photograph 13, at point C looking towards point CE1



Photograph 14, close up at point C looking towards point CE1



Photograph 15, at point CE1 looking towards point C




Photograph 16, at point CE1 looking towards point CE2




Photograph 17, to the west of CE1 looking towards the line of the route between CE1 and CE2



Photograph 18, between CE1 and CE2 looking towards CE1



Photograph 19, between CE1 and CE2 looking towards CE2



Photograph 20, nearer to CE2 looking towards CE1



Photograph 21, nearer to CE2 looking towards CE2




Photograph 22, to the south-west of Hazlegrove School drive looking towards CE2




Photograph 23, between points CE2 and CE3 looking towards CE3



Photograph 24, at point CE3 looking towards point E



Photograph 25, between points CE3 and CE4



Photograph 26, between points CE4 and E looking towards CE4



Photograph 27, between points CE4 and E looking towards E